

IV&V Overview

- Intermap established an IV&V team in 2004
- Part of Customer Care Department
- Work independently from Production
- Act as internal clients
 - Assess product accuracy, quality and usability
- Provide objective and unbiased feedback
 - Production, Sales, Management, External Clients
- Not QC, "look at the forest, not the tree"
 - Do not review all data
 - 10% sampling



Verification

- Verify adherence to product specifications:
 - Core Product Handbook
 - NEXTMap[®] Edit Rules
 - Accuracy Specs
- Data Comparison
 - Ground truth points
 - Other DEM sources
 - LiDAR, SRTM, MONA Pro Europe, National Elevation Dataset (USA)
- Using software/tools unused or unavailable to Production
 - ESRI ArcGIS with Spatial Analyst & 3D Analyst
 - Global Mapper



Validation

- Ensure Core Products meet application requirements
- Validate suitability of NEXTMap® data in a variety of end-user applications:
 - Hydrology
 - 3-D Visualization
 - Line of Sight Analysis





NEXTMap® IV&V Reports

Production

IV&V Reports

Pre-Fdit

Mission Planning/ Acquisition

 \longrightarrow

Pre-Edit Reports

Image Processing/ DEM Creation

Timely Feedback

Post-Edit

Editing/Quality Control

Data Delivery

Post-Edit Reports

• 10% Tile Review

Final Report



Base Station and Corner Reflectors

- Established prior to acquisition
- Ensure the horizontal and vertical accuracy is within 30cm
- Later used to tie-down the Intermap data









Aircraft Motion and CORVEC Checks


Ensure that artifacts potentially introduced by the aircraft during acquisition (Motion\ CORVEC) are within specified tolerances (+\-1.0m)





Pre-Edit Vertical Accuracy Assessment

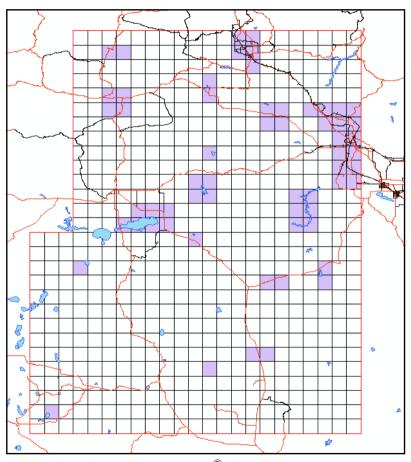
- Checks vertical accuracy of the unedited data using ancillary ground control points
- Feedback on the general quality of input data
- Errors discovered are relayed to Production as early as possible





Post-Edit NEXTMap® Block Initial Report (10% Tile Review)

- 10% of edited data is fully reviewed for:
 - Adherence to NEXTMap[®]
 Edit Rules
 - Presence of ORI seam lines
 - Degree of decorrelation and saturation
 - Ensuring proper flow of streams and rivers

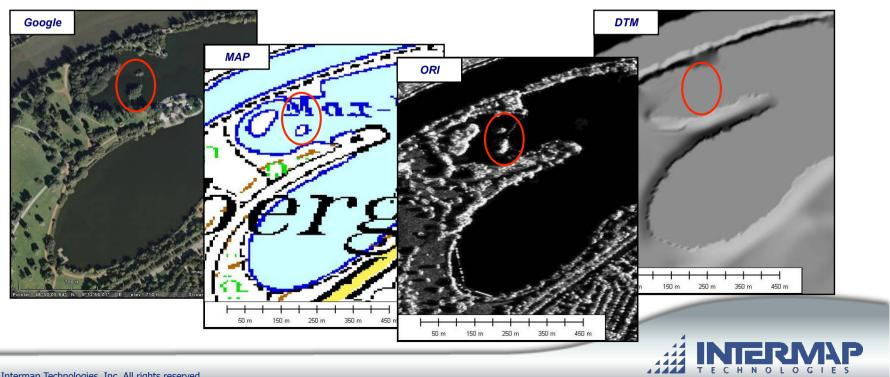


Sample tile selection for NEXTMap® Block



Final Report

- Full summary of each NEXTMap® Block following delivery to Data Store:
 - Radiometric balancing in ORI
 - Invalid negative elevations
 - Block edge checks
 - Missing island checks
 - Completeness of data
 - Data comparisons (DSM and DTM to publicly available ancillary data)



Final Vertical Accuracy Assessment

- Ensures DSM and DTM is within stated accuracy
 - Type II = Core Product
 - RMSE less than 1.0m and the 95th Percentile less than 2.0m
- Points are removed due to terrain\GPS conditions
 - Slope > 10°
 - Obstructed areas (urban and vegetation)
 - Surveyed point not on ground

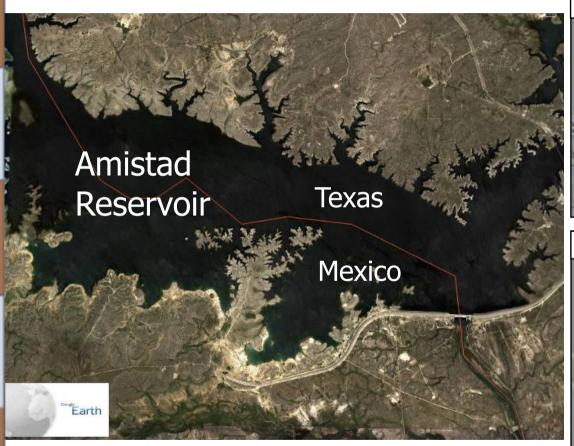


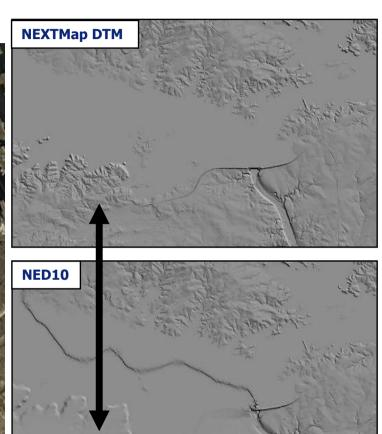
Block 3205 - VCP Report

	DSM	DTM	NED30m	NED10m
Number of VCPs	103	103	103	103
Excluded points	13	5	5	5
Included VCPs	90	98	98	98
RMSE	0.65	0.51	1.40	0.92
95 Percentile	1.37	0.98	3.05	1.74

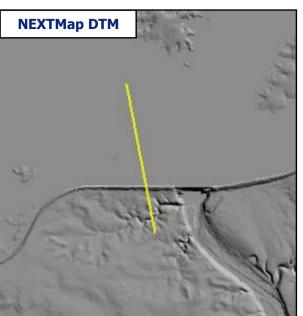


Data Comparison - Amistad Reservoir

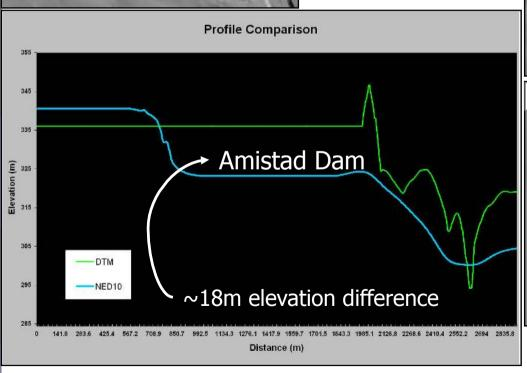









Profile Comparison NEXTMap® DTM and USGS NED10









Other IV&V Checks

- Value Added deliveries
- Core Product Repository (CPR) deliveries
- 3D Road Products reviews (under development)

- Miscellaneous requests for technical support from
 - PMs
 - Sales
 - LSAD



Questions/Comment? Thank You

